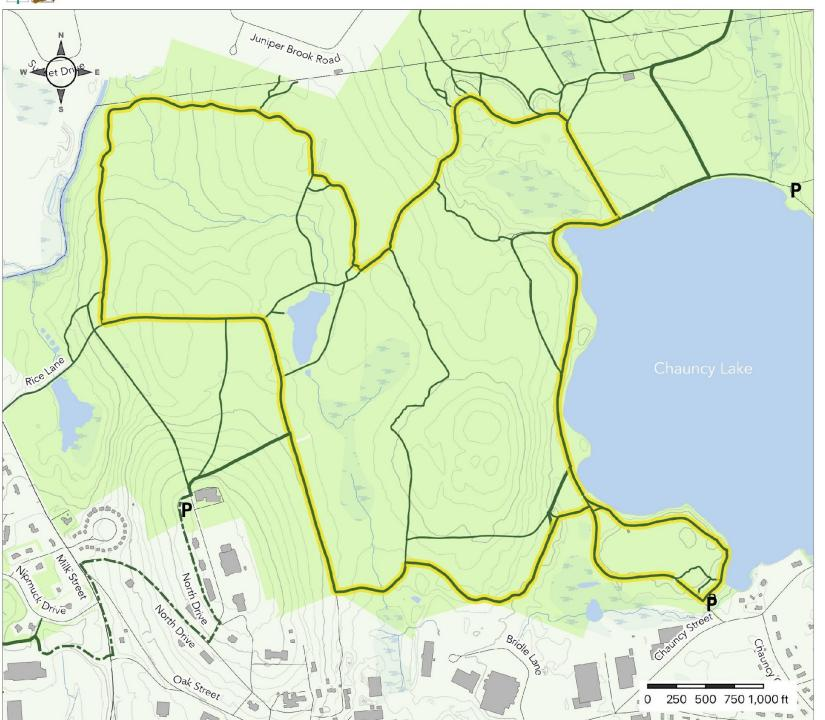


Featured hike: MacCallum Wildlife Management Area

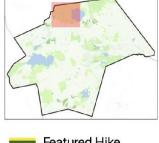


Distance: 4.2 mile loop trail (can be made shorter or longer)


Parking: Lake Chauncey Boat Ramp on Oak St (marked with P)

Trail: mostly wide & flat, but trails are not marked or maintained so some route-finding skills are needed.

Notes: look for birds on the lake and Assabet River











Source data obtained from the Office of Geographic Information Systems (Mass GIS), Open Street Maps (OSM), and global positioning systems (GPS). Boundaries are approximate. Map produced by Westborough Community Land Trust, 2022.