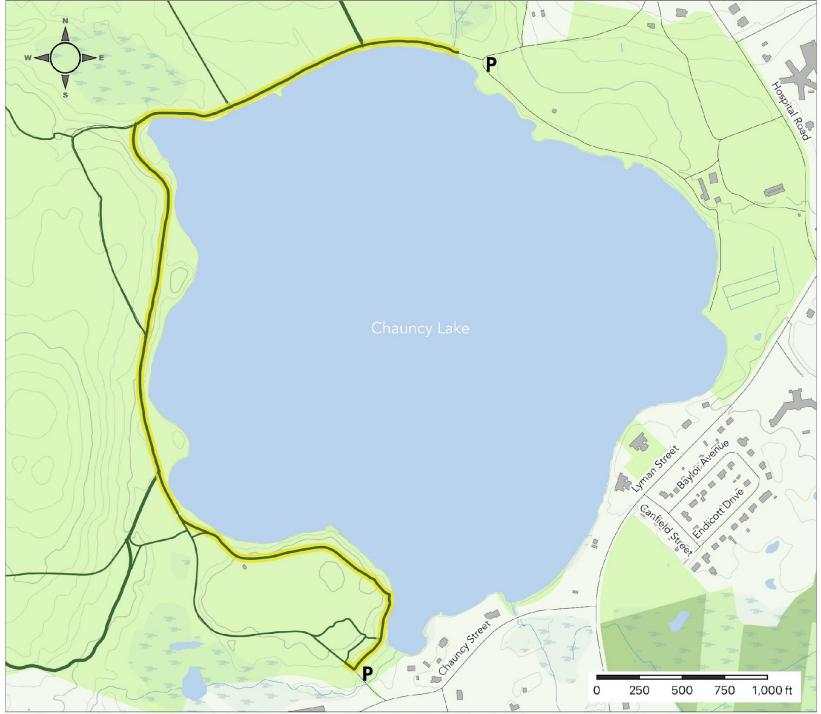


## Featured hike: Chauncy Lake Shore

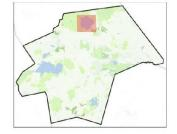


**Distance** 1.2 miles one way (2.4 miles there and back)


**Parking** either at Lake Chauncy Trailhead near the ball fields, or Lake Chauncy boat ramp

**Trail**: mostly flat, wide, old road

**Notes**: Easy hike along the edge of a pretty lake. Look for swans and other water birds. Is anyone fishing or boating on the lake?







P Parking

Kiosk

Source data obtained from the Office of Geographic Information Systems (Mass GIS), Open Street Maps (OSM), and global positioning systems (GPS). Boundaries are approximate. Map produced by Westborough Community Land Trust, 2022.